### State of Alabama (CIAP) Coastal Impact Assistance Program Plan

Fiscal Year 2007 and 2008



Public Meeting to Release the Draft CIAP Plan Thursday, August 30, 2007 at 6:00 pm Five Rivers Alabama's Delta Resource Center

Bob Riley, Governor, State of Alabama
M. Barnett Lawley, Commissioner, Alabama Department of Conservation and Natural Resources Prepared by the State Lands Division,

Alabama Department of Conservation and Natural Resources August 2007



Draft State of Alabama
Coastal
Impact
Assistance
Program Plan



State of Alabama Department of Conservation and Natural Resources



**Baldwin County Commission** 



**Mobile County Commission** 

#### **Project Summary**

	Tier 1 Projects	Tier 2 Projects
State of Alabama	23	34
Baldwin County	11	4
Mobile County	15	12
Total	49	<b>50</b>


Authorized Use #1: Projects and activities for the conservation, protection, or restoration of coastal areas, including wetland

Investigation of Restoration of Hydrology on Mobile Bay Causeway (AL-12)



Authorized Use #1: Projects and activities for the conservation, protection, or restoration of coastal areas, including wetland

Acquisition of Property for Conservation and Public Access (Property along Fish River BC-2)



## Authorized Use #2: Mitigation of damage to fish, wildlife, or natural resources.

Freshwater
Mollusk and
Fish
Enhancement
and
Restoration in
Coastal River
Systems
(AL-18)








## Authorized Use #3

Planning assistance and the administrative costs of complying with this section




Authorized Use #4: Implementation of a federally-approved marine, coastal or comprehensive conservation management plan.

Water-Based Nature Trail Development (AL-5)



# Authorized Use #4: Implementation of a federally-approved marine, coastal or comprehensive conservation management plan.

Gulf State Park Pier Reconstruction (AL-13)



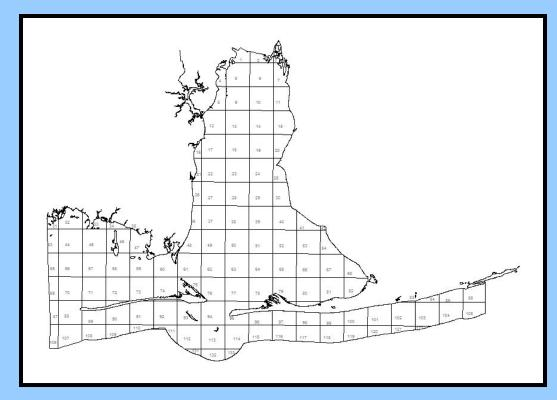
Authorized Use #4: Implementation of a federallyapproved marine, coastal or comprehensive conservation management plan.

Mobile County
River Delta
Tourism and
Welcome Center
Improvements
(MC-2)



Authorized Use #5: Mitigation of the impact of Outer Continental Shelf activities through funding of onshore infrastructure projects and public service needs.

GIS-based Inventory of Oil and Gas Leased Tracts Including Pipelines and Infrastructure (AL-6)



Written Comments on the Draft Plan can be submitted until 5:00 pm October 1, 2007 to:

Alabama State Lands Division Five Rivers Alabama's Delta Resource Center

30945 Five Rivers Boulevard, Box 4 Spanish Fort, AL 36527

dcnr.ciap@dcnr.alabama.gov

For more information please visit:

www.alabamaciap.com



**CIAP Contacts:** For additional information on CIAP projects contact:

Will Brantley
Alabama State Lands

Tel: (334) 242-5502/Fax: (334) 242-0999

E-mail: Will.Brantley@dcnr.alabama.gov



Julie Batchelor, Senior Natural Resource Planner Baldwin County Planning and Zoning Department Tel: (251) 580-1655 ext. 7255/Fax: (251) 937-0293 E-mail: jbatchelor@co.baldwin.al.us



Bill Melton, Environmental Services Director Mobile County Public Works

Tel: (251) 574-3229/Fax: (251) 574-4722

E-mail: bmelton@mobile-county.net

